Valuing Nature's fundamental component

Julie Harrald

The Geology Trusts, Geological Records Centre, University of Worcester, Henwick Grove, Worcester, WR2 6AJ. Julie@TheGeologyTrusts.org

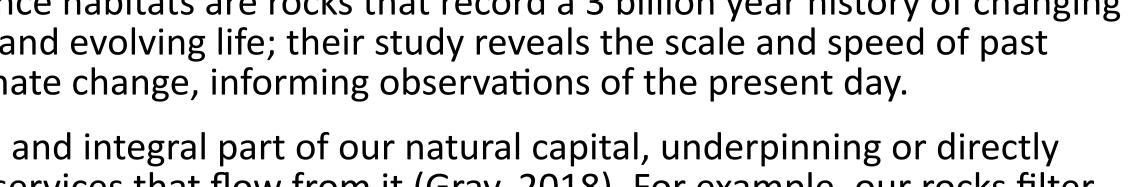
Introduction

Britain has a diversity of landscapes rarely encountered in such a small geographical area anywhere else in the world. Underlying these landscapes and controlling their topography, hydrology, soils and hence habitats are rocks that record a 3 billion year history of changing environments, climate and evolving life; their study reveals the scale and speed of past environmental and climate change, informing observations of the present day.

Our geology is a critical and integral part of our natural capital, underpinning or directly providing many of the services that flow from it (Gray, 2018). For example, our rocks filter water, provide building materials, regulate carbon, control landscapes, influence our 'sense of place' and are a scientific heritage of international importance, as this poster illustrates.

Geology drives natural process and sustains our prosperity. It should be included in a holistic approach to understanding, valuing and conserving nature and hence incorporated into policy, planning and decision-making (Gordon & Barron, 2013).

From November 2019 to January 2020 a project will take place to identify how geology should be incorporated into natural capital and ecosystem services assessments and where the required data can be found. Please engage with us.








Geological sites provide knowledge about how our world works, allowing us to access its resources and services. It was by visiting sites in the NW Highlands such as this at Glencoul, that pioneering British geologists in the late 19th century realised that mountain belts are built as vast slabs of rock are thrust forward, one above the other. These locations are now world famous for these discoveries. (http://www.see.leeds.ac.uk/structure/mtb/index.htm)

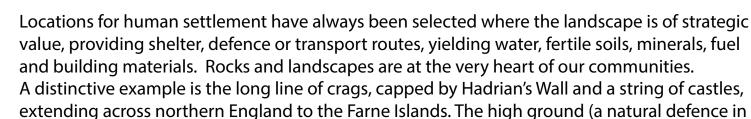


Quarries, be they for brick clay, building stone or aggregate, provide a range of services throughout their life. They provide construction materials, andfill and burial space; they support a range of nabitats; some yield knowledge about past life and environments as new rock is exposed; and many give cultural services such as green space, education and fossil collecting. 🦳 🦲 🔶





Martin Whitele










SERVICES

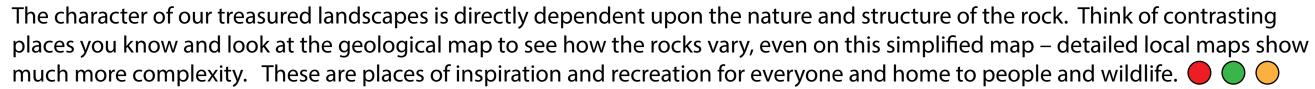


Supporting

times past) is formed by the Great Whin Sill, a massive slab of hard black igneous rock that is perfect for road building. In addition, the sill creates rare soils that support an important assemblage of alpine plants, forms sea cliffs that host critical seabird colonies and underpins some extraordinary landscapes. (https://www.geolsoc.org.uk/GeositesHadrian)

Karst areas provide many services. Limestone dissolves easily in rain water, forming distinctive landscapes and caves, each popular for recreation. The rock is a store of carbon, the fissured rock channels water, caves may be mined for industrial or ornamental minerals, caves provide rare habitats and cave deposits (speleothems) are 'important palaeoenvironmental archives': they provide highly detailed (seasonal to decadal resolution), continuous data that can be used to reconstruct a history of rainfall, temperature, soil conditions and past climate (Fairchild & Treble. 2009). 🛛 🛑 🦳 🦳 🔶



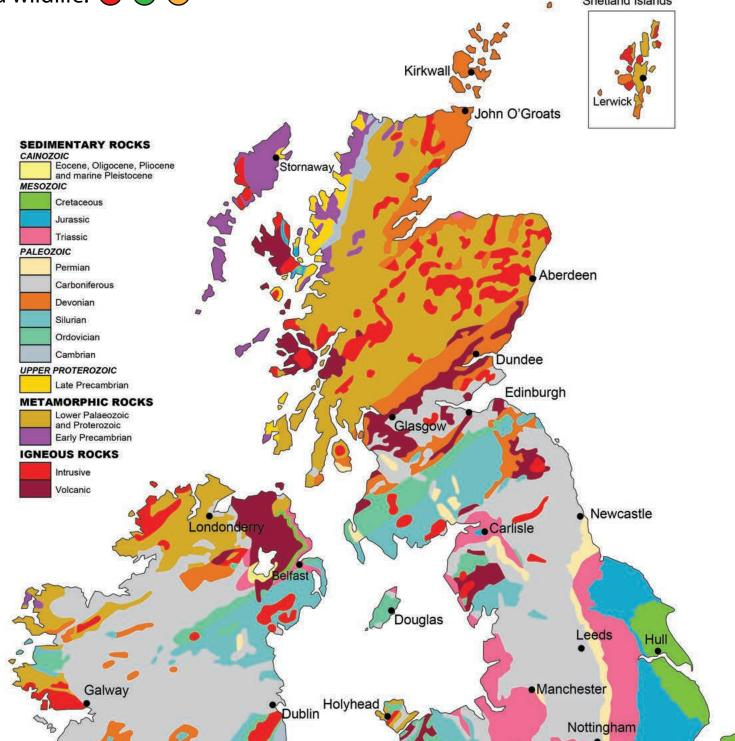










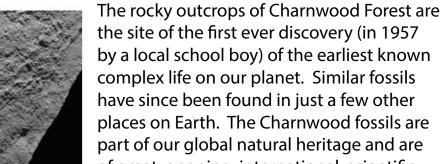







Understanding geology has been fundamental to securing our fuel and energy needs, from the safe mining of coal to finding oil and gas fields.







Chalk limestone was extracted here, on the Chilterns, to make cement, and exposed evidence of three major phases of climate change over the last 240,000 years (Murton et al., 2015). The site is now a nature reserve with chalk grassland, woodland and wetland habitats. Chalk and Quaternary geology is being conserved and interpretation information is being developed for the 1 million people who visit the site each year (Gordon, in press). Hence, in terms of ecosystem services, this site provides building materials, carbon regulation, water filtration, important scientific heritage, mixed habitats, greenspace and recreation.



Rocks filter, channel and store our essential groundwater resource. The Triassic sandstone exposed in the tunnelled crag upon which Nottingham Castle is built is part of one of the most important aguifers in the UK (UK Groundwater Forum). In addition, these famous man-made caves

have been used as homes, cellars and workshops in their long history, and are a popular tourist attraction today.

Surface reservoirs are best on impermeable rock.



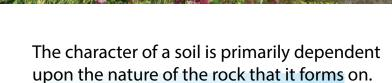
Did you know that there are nine UNESCO Global Geoparks in the British Isles? Fforest Fawr in south west Wales, with its beautiful waterfalls, is one of them.



A Geopark is an area with outstanding geological heritage that uses this as a catalyst for generating social and economic benefits for the local area,

often through geo-tourism using the geological story as a golden thread for creating visitor experiences connected to the Earth.

(http://www.unesco.org/ new/en/natural-sciences/ environment/ earth-sciences/ unesco-global-geoparks/)



CP12/076 British Geological Survey © NERC.

All rights reserved



Red clay soil on red mudstone, Worcestershire






As we reduce our dependency on hydrocarbons, the same technologies and skills will enable us to make safe foundations for wind turbines, develop geothermal energy and sequester greenhouse gases underground.

mages - Ammonite and

A Walk Through Time © Jurassic Coast Team



BBC Sign in

world class'

() 4 May 2013

England Local News Regions Leicester

of great, ongoing, international, scientific importance for their evolutionary significance, helping us to understand the development of life on Earth (Wilby et al., 2011). 🔵 🔴 👉

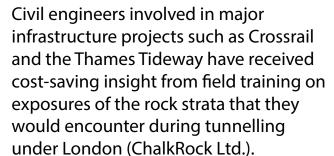
Geologists say thousands more fossils exist at a Leicestershire site than previously realised

The 15th century moated manor house at Baddesley Clinton is built of local Arden Sandstone, an unusual grey stone with rippled bedding and a diagnostic red algal growth. When the National Trust needed to make repairs, a local geologist identified the original delve just 400 yards from the house. Stone was dug and seasoned by traditional methods and used for the restoration, and will weather to a perfect match with the original.

© Hugh Jone









"A Walk Through Time"

The Jurassic Coast displays a near complete and continuous record

of the Mesozoic Era of Earth history, from the Triassic,


through the Jurassic to the Cretaceous Period of time.

Coast's designation as a World Heritage Site in 2001. This is one of the most popular destinations in Britain, drawing visitors from all over the world to hunt for

It is geology of global importance that led to the

fossils and enjoy its wonderful scenery. (https://jurassiccoast.org/) 🔵 🔵 🔶





There are few places where the internal structure of our rocks is exposed as well as on the coast. The dramatic folding of the rocks from Cornwall through Pembrokeshire to south west Ireland occurred 290 million years ago when southern Britain was the frontier of a continental collision. The same event was responsible for the intrusion of the granite which creates the high moorland and tors of Dartmoor. These geological features make these favourite places for sightseeing, hiking and photography amongst many other recreational activities, including geo-tourism. 🛛 🔵 🔶 (https://www.geolsoc.org.uk/Plate-Tectonics/)





Pale grey soil on slate bedrock, Cornwall





modern transport, most buildings was The stone creates our 'sense of place'. The market town of Corsham in Wiltshire is built with Great Oolite, more often known as Bath Stone. This is still there today.



A high-resolution study of the sedimentary rocks exposed in the cliffs near Kimmeridge demonstrated that the rocks record cyclic variations in climate and sea-level change during part of the Late Jurassic (157 – 149 million years ago). (Morgans-Bell, et al., 2001; Weedon, et al., 2004) 🦳 🦲 📥

he country reflect the local geology, as before construction material for usually sourced nearby. quarried (underground)

Old stone villages across



Habitats can be profoundly influenced by the rock type on which they develop. A study on the South Downs found that the type of orchid present could be correlated with subtle changes in the strata of the Chalk (Mortimore, 2014, pers. comm.)



References

Fairchild, I. J. & Treble, P. C., 2009. Trace elements in speleothems as recorders of environmental change. Quaternary Science Reviews 28, 449–468. Gordon, in press. Box 8.4 In Crofts, R. et al. IUCN WCPA Best Practice Guideline on Geoconservation in Protected Areas. IUCN, Gland Gordon, J. E. & Barron, H. F., 2013. The role of geodiversity in delivering ecosystem services and benefits in Scotland. Scottish Journal of Geology, 49, (1), 41-58. Gray, M., 2018. The confused position of geosciences within the "natural capital" and "ecosystem services" approaches. Ecosystem Services, 34, 106-112.

Morgans-Bell, H., Coe, A. L., Hesselbo, S. P., Jenkyns, H. C., Weedon, G. P., Marshall, J. E. A., Tyson, R. V. & Williams, C. J. 2001. Integrated Stratigraphy of the Kimmeridge Clay Formation (Upper Jurassic) based on exposures and boreholes in south Dorset, U.K. Geological Magazine, 138(5), 511–539. Murton, J. B., Bowen, D. Q., Candy, I., Catt, J. A. Currant, A., Evans, J. G., Frogley, M. R., Green, C. P., Keen, D. H., Kerney, M. P., Parish, D., Penkham, K., Scheve, D. C., Taylor, S., Toms, P. S., Worsley, P. & York, L. L., 2015. Middle and Late Pleistocene environmental history of the Marsworth area, south-central England. Proceedings of the Geological Association, 126, 18 – 49. Weedon, G. P., Coe, A. L. & Gallois, R. W. 2004. Cyclostratigraphy, orbital tuning and inferred productivity for the type Kimmeridge Clay (Late Jurassic), S. England. Journal of the Geological Society, London, 161, 655–666. WIIby, P.R., Carney, J. N. & Howe, M. P. A., 2011. A rich Ediacaran assemblage from eastern Avalonia: Evidence of early widespread diversity in the deep ocean. Geology, 39, (7), 655-658.